(\mathbb{AP})

Palaeoenvironments and Cultural Sequence of the Florisbad Middle Stone Age Hominid Site, South Africa

Kathleen Kuman*

Department of Archaeology, University of the Witwatersand, Wits 2050, Johannesburg, South Africa

Moshe Inbar

Department of Geography, University of Haifa, Haifa 31999, Israel

R. J. Clarke

Institut für Anthropologie und Humangenetik, Johann Wolfgang Goethe-Universität, Frankfurt am Main, Germany, and Sterkfontein Research Unit, Department of Anatomical Sciences, Medical School, University of the Witwatersrand, Johannesburg 2193, South Africa

(Received 7 November 1997, revised manuscript accepted 14 September 1998)

Florisbad, an open-air spring site with 7 m of strata, has yielded the type assemblage of Middle Stone Age (MSA) fauna, the cranium of an archaic hominid in 1932 and an extensive sequence of MSA artefacts in the 1980s. The cultural assemblages include an early MSA dated broadly to $279,000 \pm 47,000$ years, a highly retouched form of MSA at $157,000 \pm 21,000$ years and a minimally retouched, expedient MSA assemblage from a series of occupation horizons at $121,000 \pm 6000$ years. The latter represents multiple brief visits to a hunting and butchery site on the edge of an active spring pool, where periodic sedimentation gently buried occupation debris in a near-pristine context. Periods of lower spring discharge are represented by organic horizons as swampy vegetation encroached on the springs, while periods of higher spring discharge created pools. Overall the spring sequence indicates low-energy subaqueous environments similar to lakes, ponds or backwater sites. The sequence is characterized by fine sands, silts and clays responsible for the good archaeological preservation.

Keywords: FLORISBAD, MIDDLE STONE AGE, ARCHAIC *HOMO SAPIENS, HOMO HELMEI*, PALAEOENVIRONMENTS, PLEISTOCENE, FLORISIAN LAND MAMMAL AGE.

Introduction

n 1981, the National Museum in Bloemfontein (South Africa) began a new series of excavations at the historically important Middle Stone Age spring mound site of Florisbad (Figure 1). The springs were discovered in 1912 as an important palaeontological site (Broom, 1913) and collections of fauna and artefacts were made in 1917, 1926 and 1928 (Dreyer & Lyle, 1931; Hoffman, 1955). In 1932, a large-scale effort by T.F. Dreyer opened up a number of spring vent deposits and uncovered not only many fossils and artefacts of the Middle Stone Age (MSA), but also a hominid cranium and associated tooth (Dreyer, 1935, 1938; Rightmire, 1978; Clarke, 1985). The historical

*For correspondence at: Dept. of Archaeology, Univ. of the Witwatersrand, Private Bag 3, Wits 2050, Johannesburg, South Africa. Fax: (011) 339–1620; E-mail: 107Kath@Cosmos.Wits.ac.za

significance of the fauna from this site (Hoffman, 1953; Ewer, 1957, 1962; Hooijer, 1958; Wells, 1962, 1967; Cooke, 1963, 1967) resulted in recognition of the Florisian Land Mammal Age. This period includes species characteristic of MSA fossil assemblages younger than at least 130,000 but perhaps 400,000 years, persisting until the Holocene (Hendey, 1974*a*, *b*; Klein, 1984).

The slightly saline warm springs emerging at Florisbad have a temperature of c. 29°C and emit gases containing 70% methane and 10% hydrogen (Rindl, 1915). A cluster of spring eyes at the site runs in a west–north-west line and spring mound deposits consisting of clays, silts and sands up to 12 m thick occur adjacent to the site. Seven meters of stratified deposits occur within the excavation and overlie bedrock of dolerite at the Great Western Eye (Figure 2) and Ecca shale in the Main Excavation (Figure 3). At Florisbad

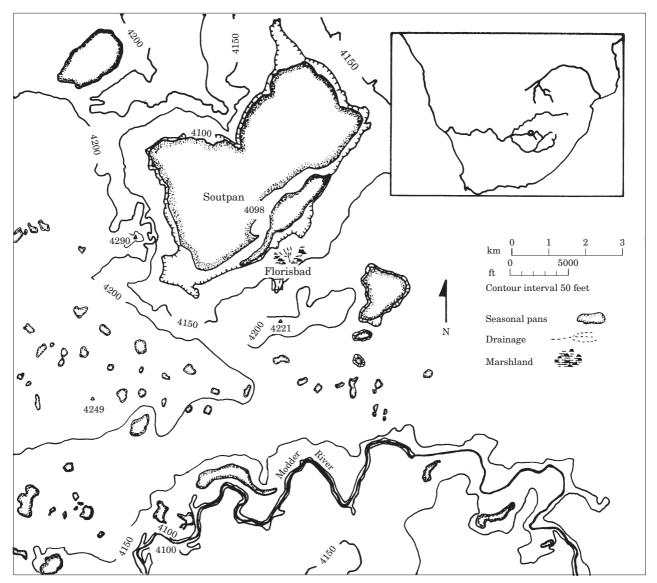


Figure 1. Location of Florisbad (28°46'S, 26°04'E), south-east of the Soutpan lake.

and other locations in the region, such springs emerge at points where intrusions of dolerite have created fissures in the shale. Figure 2 also shows a section through part of one spring vent, the Great Western Eye. Although the base of the spring eye is not seen in this section, the profile clearly illustrates the disturbance which erupting springs cause to overlying stratified deposits. Sand pipes and disturbed sands overlie the eye and preserve exploded blocks of peats and clays.

The dating of Florisbad has long been problematic, with attempts at both uranium series and thermoluminescence methods proving unsuccessful (Kuman, 1989: 30; Joubert, 1990). Recently, however, values have been reported with electron spin resonance (ESR) dating of tooth enamel and optically stimulated luminescence (OSL) dating of sediments (Grun *et al.*, 1996).

The hominid tooth was thus broadly dated at $259,000 \pm 35,000$ years, while the earliest layer gave a value of $279,000 \pm 47,000$ years. Tooth enamel from disturbed spring-vent deposits produced a range from 100,000 to 300,000 years. Even given their wide range of error, these ESR-OSL dates provide a better appreciation of the true antiquity of the site and support the suggestion that the basal units contain an early phase of the MSA (Kuman, 1989). Although the hominid cranium has in the past been referred to archaic Homo sapiens (Clarke, 1985; Kuman & Clarke, 1986), recent research demonstrating specific separation of Neanderthals from sapiens (Schwartz & Tattersall, 1996; and see Krings et al., 1997) serves as a caution against placing the Florisbad hominid into Homo sapiens. It could be close to a species distinct from Homo sapiens, such as H. rhodesiensis. As only

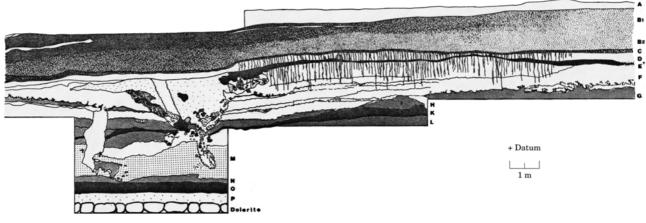


Figure 2. A west wall profile of the Florisbad excavation at the Great Western Eye, beginning at 1.15 m north of datum point and running northwards towards the Main Excavation. Horizontal and vertical scales are the same. Letters correlate with the units in Figure 3: B & C are the Holocene levels; D represents a cultural hiatus which may relate to the Last Glacial Maximum; E–P are Pleistocene MSA Units. The Holocene levels show how thick peaty sediments at the spring gradually change to silty and clayey sands away from the spring eye (+Datum=vertical datum line).

part of the calotte and face is preserved, there is insufficient basis for assigning it to any particular species and perhaps it should for the moment be left as *Homo helmei* (Dreyer, 1935).

The purpose of this paper is to set on record the archaeological findings and palaeoenvironmental analysis of work directed by R. J. C. between 1981 and 1984, which focused on the taphonomic history of the site and the cultural sequence contained in 7 m of deposits adjacent to and north of the western spring vent which yielded the hominid (Kuman & Clarke, 1986; Brink, 1987; Kuman, 1989). In the ensuing years, excavations by the National Museum have continued. Three more test pits have been sunk to bedrock and the important occupation horizons have been opened over a much larger area to retrieve spatial information (Henderson, 1995, 1996; Brink, Henderson & Rossouw, 1996), but the cultural sequence presented here has not altered. In addition, we present sedimentological evidence for palaeoenvironmental reconstruction, which can now be put into the context of recently published research on the regional geomorphology.

Palaeogeographical Setting

The regional geology and the geomorphology of the Florisbad deposits have been described by Grobler & Loock (1988*a*, *b*) and Loock & Grobler (1988). Through extensive mapping, they demonstrated the existence of a large palaeodrainage system north, north-east and west of Florisbad, which today is evident as numerous pans associated with deflation hollows, aeolian sands and calcretized terraces and pan dunes. Grobler & Loock concluded that the genesis of the Florisbad spring mound is closely

linked to Soutpan, a massive pan north of Florisbad which owes its large size and shape to the confluence of three streams. They also argued that the spring mound is a largely aeolian deposit situated in a lunette-shaped dune downwind of Soutpan. Because the prevailing wind direction is from the north-west, dunes in this region form on the south-eastern sides of pans through deflation of pan sediments during dry phases.

At the excavation site, the Florisbad mound consists of 7 m of sands intercalated with silts, clays and organic layers referred to loosely as peats (Figure 3). This alternation of fine sediments with organic horizons was a response to large-scale shifts in climate and moisture during the Pleistocene. Butzer (1984a, b, 1988) argues that the spring flow has been determined by discharge from a deep-seated regional aquifer which responds in a complex fashion to long-term fluctuations in the water supply. As groundwater travelling along Karoo shales rose to the surface at dolerite intrusions in the shale, periods of higher discharge created sandy pools at the springs. During periods of lower discharge, peaty horizons developed as swampy vegetation encroached on the less active springs. The various peats consist of multiple soils which formed under semi- and subaquatic environments. They became submerged in periods of more active spring discharge and subsequently were buried by ensuing cyclical spring sediments (Butzer, 1984a, b, 1988). Some researchers have suggested that a Soutpan palaeolake complex may have enlarged to more than twice its present size during humid phases; during arid phases, dense vegetation at the springs was accompanied by pedogenesis, but at the lake shore, carbonate formation occurred and evaporation increased the mineral content of the lake water (Joubert & Visser, 1991; Visser & Joubert, 1991).

					1000	· · · · · · · · · · · · · · · · · · ·			14	E + Detem Line	L	9		- 22				0	Ld			°					
	I			N HOC	200000000000000000000000000000000000000	NEW CONTRACTOR NO.	No.		A THE ALL AND A		te-		X		10 11			i.i.		ながないためにないである		X					
Artefactual finds			Sporadic LSA artefacts N=26			LSA N=176					Decayed MSA arte- facts N=116	J3-2: N=51 Decaved MSA		J1: N=1654 MSA occupation	Occasional finds of F rest on or in sur- face of G	MSA $N=55$	MSA <i>N</i> =73		MSA $N=66$		MSA $N=54$	MSA <i>N</i> =120	MSA	N = 22	MSA	N=15	
Thickness	15-40 cm	15 cm	15 cm	15 cm 20 cm		15 cm 20 cm	c. 22 cm	c. 18 cm	5-30 cm	5-40 cm	5-50 cm	c. 10 cm	<i>c</i> . 20 cm	15-60 cm	5-35 cm	30–75 cm	10–65 cm	10 cm 20 cm	10 cm	10 cm	15-80 cm	75–115 cm	10–30 cm	35-60 cm	30–55 cm	80 cm	
Sediment description	Road rubble	Cream-coloured silty	Pade greyish-yellow silty sand	Yellow silty sand Pale area claver cand	and silt	Grey sulty sand Yellowish-grey clayey silt and sand	Pale yellow silty sand	Cream-coloured clayey	sand and silt with roots Pale brown silty sand with roots (paleosol)	Cream-coloured silty sand with roots	Organic silty sand with roots	White to pale brown fine	White to pale brown fine to medium sand, cross- bedded	White to pale brown fine to medium sand	Black "flame"-structured organic silty sand	White sands, 2 to 4 lay- ers	Dark grey organic sand and silt	White silt and sand Dark organic sand and	White clayey silt and sand	Dark organic sand and silt	Grey organic sand and silt	Yellow silty sand with roots	Grey organic silty sand	Black organic silty sand	Grey-green sandy silt with some roots	Green sand silt with roots	Shale
Sample		Т	S	ч	× ,	4 0	z	MM	М	Г	Ж	J3	J2	lí	п	not in present profile	Ι	Н С	Ч	Ш	EE	D	CC	С	в	¥	
Terms used historically			Peat IV			Yellowish Sand	Hard Yellowish Ground (1952)				Peat III		Grey Sand		Ash-Grey Sand resulting from organic matter (1952)				Peat II			Green Sand (1932) Blue-Green Clay and Loam (1952)	Peat I	ГСан 1 -	Blue Ground (1932)	Brown-Yellow Sand underlain by a Ba- sal Peat and Blue Ground (1952)	
Unit	A	Upper B	(upper Peat			Lower B	(lower Peat IV)	C		D	Е		Ц		σ	Н	I		К		Γ	М	Z	0		۵.	Bedrock

Figure 3. Stratigraphical units and corresponding profile from the deep trench in the Main Excavation (at 30 m north of datum point). The stratigraphical units identified in the 1980s (Column 1) are matched with the terms used by earlier excavators (Column 2). Sedimentological analysis has been performed on samples from stratigraphical subunits (Columns 3–5). The artefact assemblages (Column 6) show a lengthy sequence of MSA in the mid-to upper Pleistocene units and LSA in the Holocene Units. Horizontal and vertical scales are the same.

During periods of the Pleistocene when the water table was high, Florisbad and other springs in the region would have created a lush landscape with pools and streams which connected with the larger palaeodrainage system and with Soutpan. Therefore, the Florisbad spring would have fed its own pools, but at times these may have merged with the Soutpan palaeolake and the larger palaeodrainage system. The revised palynology of Van Zinderen Bakker (1988, 1989, 1995) concludes that during wet phases grasses were dominant, with a lush palaeolake habitat surrounded by semi-desert or treeless grassland. During drier phases, the palaeolake became brackish and its margins were colonized by halophytic (salt-hardy) plants. During the accumulation of the basal units, a treeless alpine grassland implies that sedimentation began first in a cool, moist phase. The pollen profiles and the species composition of the fauna suggested to Scott & Brink (1992) that human occupation would have been prominent in wetter phases.

New Palaeogeographical Analysis

The hydrology and regional geology of Florisbad suggest that during the Pleistocene a variety of microenvironments existed in response to the waxing and waning of the springs, as well as the expansion and contraction of the lake. A recent sedimentological study (Rubidge & Brink, 1985) supports this interpretation. In 1981, A. Keyser and D. Otto of the Geological Survey assisted our research with the drilling of 31 boreholes to analyse the deposits on and away from the spring mound over a distance of 650 m in the direction of Soutpan, the shore of which is less than 1 km to the north-west at its closest point. With the exception of some broad-scale correlations of limited value, sedimentological analysis showed little correspondence in deposits between even adjacent boreholes, although it did confirm that organic-rich layers were limited to the central part of the site. Sedimentary facies change rapidly across the deposits and wedge out laterally over short distances, which would be expected from microenvironments associated with the springs over time (Rubidge & Brink, 1985).

The new sediment analysis by M. I. is presented in Figure 3 and Table 1 and is based on a complete sequence of samples to bedrock collected by R. J. C. and K. K. from this trench. Four additional trenches to bedrock and closer to the western spring were also dug. They produced very similar sediment samples which, however, were unfortunately lost in shipping. The sediments are composed of silicate minerals and sand grains are of quartz. Grain size and surface properties of the sediments have been analysed following Friedman (1961), Folk (1966), Krinsley & Doornkamp (1973), Tankard (1974), Bull & Goldberg (1985) and El-Ella & Coleman (1985).

Table 1. Median values for Florisbad sediment samples (μm)

Sample	Median	Sample	Median
A	7	J	145
В	40	J-1	225
Lower C	49	J-2	145
Upper C	87	J-3	195
CĈ	100	K	140
D	53	L	93
EE	47	MM	87
Е	55	М	87
F	40	Ν	61
G	70	0	37
Н	43	Р	40
Ι	61	Q	83
II	87	Ř	93
		S	93

Grain-size distribution of the sediments shows that most material is fine sand intercalated with silt and clay. Sand layers are more than 10 cm thick, with small cross-bedding features. No thin layers are found, as in yearly or short cyclical deposition systems. Bedding contacts are sharp in the Pleistocene levels, indicating sudden changes in the environmental conditions, such as increase or decrease in the spring water discharge. The archaeology and the available dates suggest a long hiatus in sedimentation for the late Pleistocene and the levels resume in the early Holocene. Bedding contacts in the Holocene levels are more gradational.

There are no stromatolites and no evidence for chemically or biochemically induced precipitation as in hot spring environments (Jones, Renaut & Rosen, 1997). We assume, therefore, that the water palaeotemperature was similar to the present one. Coating of grains is by silica precipitated from evaporating waters. There are no travertine deposits as in carbonate springs (Pedley, 1990) and the different stratigraphic layers reflect changes in the environmental water regime from open lake conditions to vegetated marshland which deposited the peaty layers.

The sand samples are uniform in size distribution and mainly unimodal, although six samples are bimodal. This indicates that most sediments accumulated under uniform environmental conditions, but six of the 26 units accumulated under varying conditions or varying flow strength. Most samples are rightskewed, reflecting deposition in areas of low energy. As most material is in the silt to fine sand range, this points to hydraulic transportation by suspension under low-energy conditions and not as fluvial bedload (Visher, 1969; Friedman & Sanders, 1978; Lambiase, 1980).

The vertical sequence through the strata indicates stages of higher and lower discharge, while variation within the sequence reflects gradual changes in the water discharge and in the extent of the flooded area. Grain size distribution indicates that the Florisbad sediments evolved under several composite geomorphic regimes and that they have not been reworked after deposition. Overall, the interpretation for the springs sequence is one of homogeneous environmental conditions, similar to the low-energy subaqueous environments of lakes, ponds and backwater sites. As the level of discharge at the springs altered over time, the microenvironments sampled in the Main Excavation trench varied from spring eyes to pools, channels and overbank deposits.

Twenty-two samples were selected for scanning electron microscope (SEM) analysis, each being magnified $100 \times$ and $300 \times$ and several $1000 \times$ and $2000 \times$. Results on the grain shapes and surface features concur with Grobler & Loock (1988a, b) and Van Zinderen Bakker (1989) that the spring sediments derive predominantly from an aeolian source. In contrast, Butzer (1988) argues for a source in the decomposition of the underlying Ecca shale and subsurface dolerite rocks through which the springs emerge. He believes that the sub-rounded morphology of the grains is unlikely to be significantly aeolian, with the exception of the Holocene deposits. Indeed, most of the sand is not well rounded but is subrounded. However, subrounded aeolian sands are known to exist, for example, in the Libyan Desert (Krinsley & Doornkamp, 1973: 67). Analysis of sand from the surrounding dunes could resolve this problem more definitively, but other lines of evidence argue for a predominantly aeolian origin for the sediments.

First, grains demonstrating upturned plates are common in the sequence. Such features are created by wind abrasion causing impact between grains (Krinsley & Doornkamp, 1973). Secondly, 78% of the samples are under 100 µm in mean size and are thus within the size range for aeolian sand (Visher, 1969). Thirdly, the unimodal size distributions and the degree of leptokurtosis also support an aeolian source. At the same time, however, we must consider that sediments in more arid environments usually have complex transportation histories which may subject them to recycling by both wind and water. The most plausible scenario for Florisbad is one in which vegetation growing at the springs helped to trap aeolian sediments. These would then be incorporated in the spring sediment load and subjected to other influences, such as water currents and pedogenesis.

Surface textures of the sand grains indicate a subaqueous environment. Dissolution traces are on the flat surfaces of grains, which reflects weathering and grain alteration (Le Ribault, 1975). There is also silica deposition on grains due to submersion in the spring waters. Most primary impacts produced by wind-blowing are covered with siliceous deposits, showing that they occurred prior to final deposition in the subaqueous environment. This interpretation is restricted to the stratigraphical sequence from the spring mound, but parallels with local alluvial sediments suggest that the pattern is regional (Butzer, 1984*a*).

Archaeology

These conditions of low energy sedimentation and the repeated use of the springs by MSA people have resulted in nearly all of the layers preserving archaeological material. Figure 3 shows the 16 lithological units identified in the Main Excavation trench, which range from the later part of the mid-Pleistocene to the recent Holocene. Of the 12 MSA units present, all but one contain artefacts. Thus, most sedimentation events represent times when the springs attracted hominids, although sedimentary units with very small assemblages may reflect periods when the site was less accessible, e.g. swampy backwaters rather than pool margins. The evidence for Pleistocene occupation ends with the MSA in Unit E and archaeological finds only resume with a Holocene Later Stone Age industry known as Lockshoek, currently thought to be contemporary with the Oakhurst industry which dates to between 8000 and 12000 years (Kuman & Clarke, 1986; Wadley, 1993). The continued excavations of Brink & Henderson, which have sunk additional deep trenches and greatly enlarged the Unit F excavation (Brink, Henderson & Rossouw, 1996), show that artefacts are preserved in other parts of the spring mound, although these pits provide only small samples (Brink, pers. comm.).

Figures 4–7 illustrate the most diagnostic artefacts excavated by 1984 (and see Tables 2 & 3). None of the assemblages contradicts an MSA characterization for the entire Pleistocene sequence. Small cores and small cores-on-flakes occur throughout the sequence, which is predominantly in hornfels, and bifaces are absent in the new assemblages. We also did not find bifaces in all other collections stored at the museum (Kuman, 1989: 51-67). While the bulk of the artefacts from the site are medium-sized MSA retouched and unretouched flakes, a striking feature is several large, pointed flakeblades (Drever, 1938: plate XXIX, nos. 16–17). Four retouched points and one pointed flake in the museum collections range between 109 and 201 mm in size. Unfortunately, none is from a provenanced context. One large point (no. 16 in Dreyer, 1938) was said to be a "dagger" from Peat III, but the piece has "Peat II" written on it in ink. Only unifacially retouched points occur in both the earlier selected collections and the unselected assemblages in the 1981-1984 excavations.

The early excavators, working between 1917 and 1953, faced difficult conditions, even using convict labour in the 1950 s. They dug trenches to drain the huge volume of spring water which rose as they excavated. Some finds they actually scrounged from the sand with their feet and items were put in their pockets, which mixed contents from the different eastern and western spring vents. In the 1980s, however, we had the benefit of three petrol-driven pumps to control the spring flow. While in use, they enabled us to dig five

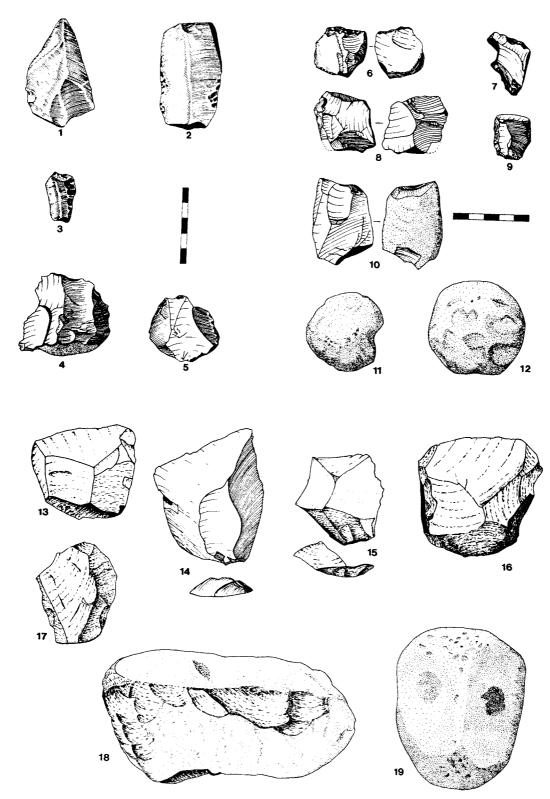


Figure 4. Nos. 1–12: artefacts excavated in the 1980s from the basal units and Nos. 13–19: artefacts excavated from the basal units, 1952–53. Scale in cm.

Unit P: No. 1, eroded triangular flake with plain striking platform. No. 2, eroded retouched flake with multi-facetted striking platform. No. 3, eroded sidescraper. No. 4: multiple-platform core. No. 5: thick flake. *Units N–O*: No. 6, scaled piece on a flake with some ventral erosion. No. 7, broken scraper. No. 8, core on a flake. No. 9, sidescraper with multi-faceted striking platform. No. 10, core on a cortical flake. No. 11, decayed stone ball, with eroded hollow on right. No. 12, decayed spheroid.

1952–53: No. 13, flake with plain striking platform, igneous stone. No. 14, flake with faceted platform, hornfels. No. 15, flake with multi-faceted platform, igneous stone. No. 16, flake with eroded butt, igneous stone. No. 17, flake with eroded butt, quartzite. No. 18, anvil with dimple-scar, igneous stone. No. 19, dimple-scarred grindstone, igneous stone.

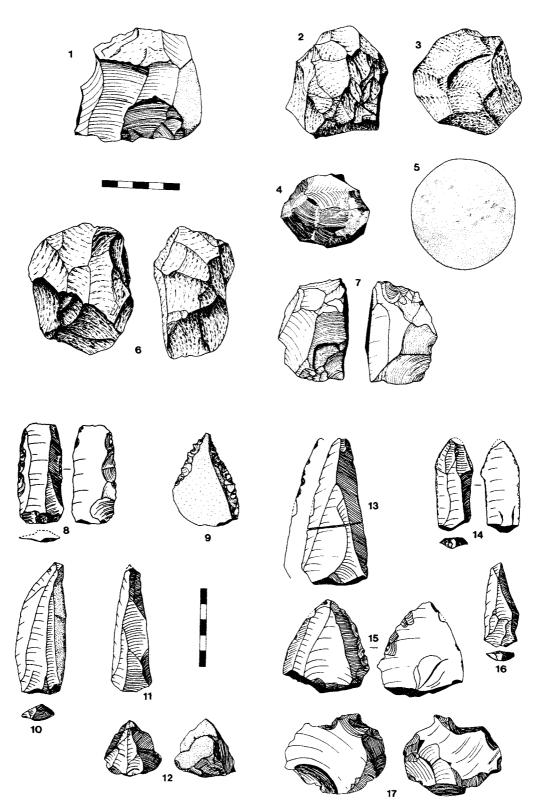


Figure 5. Nos. 1–7: artefacts excavated from the basal units, 1952–53 and Nos. 8–17, artefacts excavated in the 1980s. Scale in cm. 1952–53: No. 1, multiple-platform core, hornfels. Nos. 2–4, multiple-platform cores, igneous stone. No. 5, stone ball, igneous stone. No. 6,

multiple-platform core, approaching radial working, igneous stone. No. 7, multiple-platform core, silcrete? *Unit M*: No. 8, bifacially retouched blade with plain striking platform and retouch exposing fresh surface. No. 9, denticulated unifacial point

on a cortical quartzite flake. Nos. 10–11, triangular blades. No. 12, single-platform core. Units K–L: Nos. 13, 14 and 16, triangular blades with multi-faceted platforms from Unit K. No. 15, retouched triangular flake with multi-faceted platform from Unit L. No. 17, core on a flake from Unit L.


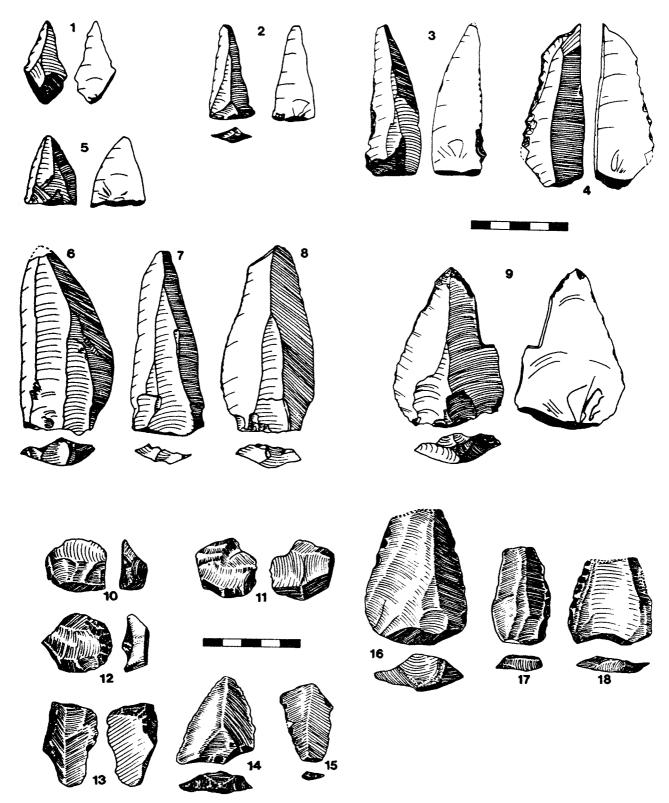


Figure 6. Artefacts excavated in the 1980s. Scale in centimeters.

Unit I: Nos. 1 and 3, multiple-platform cores. No. 2, opposed-platform core. *Unit H*: No. 4, core on a flake. No. 5, backed cutting tool. No. 6, naturally backed knife, unretouched and utilized. No. 7, notched scraper. *Unit F occupation horizons*: Nos. 8–9, sidescrapers. Nos. 10–13, backed cutting tools. Nos. 14 & 16, burins. Nos. 15 & 17, formal tools, possibly cutting tools.



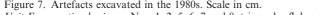


Figure 7. Artefacts excavated in the 1980s. Scale in cm. *Unit F occupation horizons*: Nos. 1, 2, 5, 6, 7 and 8, triangular flakes and blades. Nos. 3, 4 and 9: formal tools, probably cutting tools. *Unit E*: Nos. 10–12, small cores. No. 13, burin. Nos. 14–16, triangular flakes with multi-faceted platforms. Nos. 17 and 18, retouched flakes.

deep trenches to bedrock. When the pumps were turned off, however, water rose in the trenches to the level of the water table, which in 1984 was between Peats I and II.

The early MSA

The basal deposits are Units N, O and P, which should be closest in age to the origin of the springs c. $279,000 \pm 47,000$ years (Grun *et al.*, 1996). The artefacts we excavated from these levels (Figure 4. Nos. 1–12) are few and not very informative, although they appear to be MSA. However, another collection (Figure 4, Nos. 13–19 and Figure 5, Nos. 1–7) made by Meiring (1956) has traits which are compatible with the early MSA in southern Africa. There are only a few sites in southern Africa which are considered to be early MSA because their ages are estimated at >130,000 years (Volman, 1981, 1984). The currently identified assemblages do not have any special characteristics but are generally described as rather informal flake-tool kits which lack bifaces. Heavily retouched pieces and retouched points are absent, while there is a higher incidence of multiple-platform cores, small, broad flakes and flakes with intersecting dorsal scars (Volman, 1981, 1984). These traits indicate less emphasis on the prepared core technique than is common in subsequent MSA assemblages, in which pointed flakes receive more emphasis.

In Meiring's assemblage excavated from the basal layers, 75 artefacts and 19 natural stones have been identified (Kuman, 1989: 51-68). Similar to our material excavated in the 1980s, this is also a small sample but the assemblage does show certain differences when compared to the remainder of the old collections or to the large assemblage from our excavation of Unit F. First, it has a higher percentage of broad, side-struck flakes. Multiple-platform cores dominate the group and more large cores are present. Secondly, the raw materials are more varied. In contrast to the almost exclusive use of hornfels in higher levels, Meiring's collection has a majority of pieces in igneous rocks as well as a handful in quartzite and other rocks not readily identifiable (Kuman, 1989: 65). The 37 artefacts from our excavation of Units N, O and P are all in hornfels, but the sample is small.

Although these traits suggest that the industry in the basal units differs with the overlying assemblages at Florisbad and has some similarity to the early MSA elsewhere in southern Africa, the MSA here is so regionally variable that the most important criterion should, above all, be the age of the deposit. With the new dates for the earliest Florisbad sediments at >200,000 years, the best criterion for an early MSA assessment is met.

MSA, Units M-G

Above the basal layers lies Unit M, a silty sand which contains an assemblage of typically MSA artefacts (Figure 5), Nos. 8–12), including two small cores 38 and 42 mm long. Our excavated sample of 120 pieces is large for the small size of the trench. In the 1952–1953 excavation, Hoffman retrieved artefacts from an *in situ* level a few inches from the top of this unit. His account and a study of this assemblage have been published by Sampson (1972: 102-105, 1974: 202-205), who listed 130 formal tools, 13 cores and an unspecified amount of "waste". Sampson (1974) termed these artefacts the "Florisbad Industry"-the first sealed, unselected industry of highly retouched MSA for the region. Medium-length sidescrapers dominate this collection and blade dimensions characterize the majority (Kuman, 1989: 85-89). The age of this unit published by Grun et al. (1996, the olive-green sand) is $157,000 \pm 21,000$ years. However, the margin of error in this date is large and the sedimentary unit is thick (75–115 cm), which suggests that the date should be regarded as a general figure.

Above Unit M, Units H, I, K and L produced small samples of artefacts with some characteristic MSA types (Figure 5, Nos. 13–17 and Figure 6, Nos. 1–7). Unit H was not present in the Main Excavation trench and its sample of 55 artefacts derives from an intact layer adjacent to the Great Western Eye. No dates are presented by Grun *et al.* (1996) for these levels. Finds in the thin organic layer of Unit G appear to be limited to its upper portion and probably derive from Unit F. The site was then probably too swampy to be occupied.

MSA occupation horizons, Unit F

The smallest error value for the dated sequence is achieved in Unit F, dated to $121,000 \pm 6000$ years (Grun et al., 1996). Being above the water table, Unit F was excavated to the full extent of the 8×20 m grid of the Main Excavation and thus delivered a very informative assemblage. The unit is up to 90 cm thick and consists of three subunits (sampled as J1, J2 and J3) of fine to medium, white to pale brown sands, with J2 showing clear cross-bedding. J2 and J3 together contain only a small number of decayed MSA artefacts. The preservation in J1, however, is excellent. By early 1984, we had excavated 1651 hornfels artefacts, two dolerite stone balls, one hammerstone, 15 manuports and 573 specimens of bone. The thickness of J1 varied from 15 to 60 cm, but finds were distributed over a depth of 45 cm.

Although the Unit F sands are fine to medium in grain size, it is of interest that they are the coarsest sediments in the sequence. To Butzer (1988: 188), these moderate to high energy conditions suggest not a closed pond but a more extended lake, representing not more than ten millennia. Butzer also describes the deposit as "interlaminated with organic material and fine sands, arranged in wavy-bedded laminasets", which in combination with "the coarse grade of the sands precludes other than a spring origin" of a secular or seasonal nature. Our analysis agrees with this interpretation and points to a series of short-term occupations taking place on the shore of a spring-fed lake where gentle wave action buried the debris. We disagree with Visser & Joubert (1991), who interpret this phase as fluvial. Although the sediment grain sizes may be within the fluvial range, the microstratigraphical variability and lamination with fine sands and organic matter argue for a spring origin.

Most of the bone in the Unit F occupations consists of comminuted and dispersed fragments characteristic of human butchery and although the bone is in poor and friable condition, a few cut marks have been documented by Brink (1987). Of the nine species of fauna present, the majority belongs to bovid species with a body mass below 100 kg, which suggests hunting rather than scavenging (Brink, 1987). However, the partial remains of hippos are thought to result from natural deaths which were probably scavenged (Henderson, 1996). The 15 manuports are mainly igneous cobbles and several blocky slabs, most of which appear to lie in pairs for use in butchery (Kuman, 1989: 103–104). Such a function has been documented by Brain (1976: 102), who observed the Hottentots of Namibia using stone hammers and anvils in butchery and marrow extraction.

A well-preserved hearth with a flat base was excavated along the western wall of the excavation. The feature consisted of a clearly defined area of burnt sand 1×1.5 m in dimension, embedded with numerous fragments of charcoal and a few fragments of burnt bone. Only three clusters of charcoal fragments and two other pieces were found in other areas of the Unit F excavation, but these were isolated finds not embedded in burnt sand.

The nine species of mammals identified by Brink (1987) indicate a long-term accumulation at the springs. This is confirmed by the distribution of the artefacts over a depth of 45 cm of deposit. Conjoining artefacts (Figure 8) point to multiple occupations, rather than to the displacement of a single horizon in vertical space: 17 out of 18 sets of refitted artefacts exhibit only minor displacement in depth levels. The range of displacement is from 0 to 13 cm in 17 cases, with an average displacement of 5 cm. The eighteenth set was unusual in being displaced by 19 cm, but as these two pieces lay close to each other in horizontal space, this anomaly could have been due to some form of bioturbation. The overall good integrity of the deposits is matched by the horizontal distances between refitted artefacts, which are consistent with the dimensions of scatters produced by experimental flaking of stone (Kuman, 1989: 149–160). The artefacts are in sharp condition and have no significant signs of surface abrasion or other natural damage. The hornfels has a light grey powdery patina typical of indurated shale found in a spring context where oxidation is accompanied by hydration (Goodwin & van Riet Lowe, 1929: 295). If the artefacts had lain exposed on a dry land surface for a length of time, oxidation of the

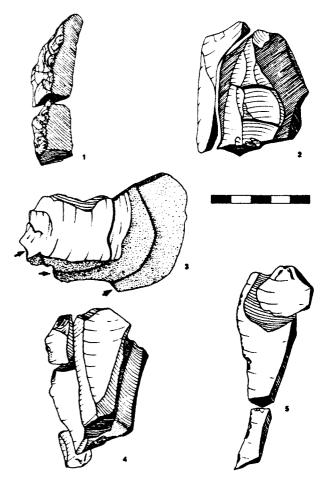


Figure 8. Several of the 18 sets of conjoining artefacts from the Unit F occupation horizons. Scale in cm. No. 1, a core rejuvenating flake in two halves. No. 2, a core with conjoined flake at left. No. 3, three flakes with cortex (platforms indicated). No. 4, a prepared core for triangular flake, with three conjoing flakes (a triangular blade, a flake on bottom left, and an incomplete flake at top left). No. 5, ventral view of a triangular blade in two parts with conjoined bulbar flake from knapping shatter.

iron content would have produced hornfels of a different colour, varying from khaki to other rusty hues (Goodwin & van Riet Lowe, 1929).

The large number of artefacts is another indication that material accumulated during repeated visits to the site because of good access to game. For a number of reasons, the artefacts do not indicate a single long-term occupation but rather the periodic flaking of stone to use in an expedient manner. First, the assemblage is dominated by small material (Table 3), with 67% classed as small flaking debris under 20 mm in size (including 40% under 10 mm). Another 3% of material is probably also flaking debris-chunks and core trimming and rejuvenating flakes. Secondly, there are few formal tools and little variety in the tool types present. Ethnographical research shows that long-term occupations tend to produce a greater variety of tool types because of the variety of activities likely to take place over time (Yellen, 1977: 76-77, 82, 107; Binford, 1978:

				Unit	t		
	Н	Ι	K	L	М	N–O	Р
Formal tools							
Retouched points					1		
Notched scrapers	1						
Backed cutting tools	1						
Bifacially retouched flakes				1			
Bifacially retouched blades					1		
Scrapers						2	1
Miscellaneous retouched pieces						1	1
Broken retouched pieces					1		
Other							
Naturally backed knives (unretouched but utilized)	1						
Complete flakes >20 mm	14	27	21	12	27	6	2
Complete flakes <20 mm	4	11	8	11	11		
Incomplete flakes >20 mm	20	10	10	8	15	5	3
Incomplete flakes, chips <20 mm	10	20	26	20	55	3	3
Core trimming flakes	2						3
Chunks	1	2			6		1
Stone balls						1	
Spheroidal polyhedrons						1	
Scaled pieces (outils écaillés)							1
Hammerstones			1				
Cores							
Single platform					2		
Multiple platform		2			1		1
Opposed platform		1					
On flake	1			2		2	
Totals	55	73	66	54	120	22	15

Table 2. Artefacts excavated from units below the occupation horizons

490–491). The location of the site on the edge of a spring is also not ideal for long-term occupation but is more consistent with a special-purpose activity (Kuman, 1989: 112-113). There are 14 formal tools present (Figure 6, Nos. 8-17 and Figure 7, Nos. 1-9), two of which are burins, while the rest are minimally retouched or heavily utilized flakes. Their mean length is 62.5 mm, with a range from 43 to 81 mm. In addition, 39 flakes show edge damage interpreted as use-wear. Similar to the formal tools, these flakes have a mean length of 60 mm, although the range is from 32 to 110 mm. The majority of formal tools and utilized flakes have dorsal-ventral edge wear consistent with use in a longitudinal cutting action (Tringham *et al.*, 1974; Frison, 1979; Lawrence, 1979; Keeley, 1980: 36-38 and see Odell, 1981: 203; Kuman, 1989: 134-138). Thus with both the formal and informal tools, a variety of uses is represented but cutting functions appear to be dominant. Although it is difficult to prove the butchery function of these flakes in the absence of micropolish analysis (to which the hornfels is not amenable), the sharp condition of the artefacts argues against natural damage to the flakes and the association with comminuted bone and with anvils supports the interpretation that cutting tools represent a significant function within the assemblage.

Fairly rapid burial of the occupation debris is evident when tests for site disturbance are applied (Isaac, 1967; Schick, 1986). The size distribution of artefacts shows a complete and undisturbed accumulation: there is a full range of flake sizes, as well as a majority of small flaking debris under 20 mm (Figure 9) Artefact orientations show a bimodal pattern for pieces over 40 mm size: 29% of alignments are east-west and 23% are north-south (Kuman, 1989: 161-165). This pattern indicates that artefacts in an east-west orientation have stabilized primarily transverse to the current direction and secondarily in parallel alignment with the current (Schick, 1986), which would have been towards the north as the active spring lay south of the occupation. Artefacts were thus affected by the spring flow and made in-place adjustments, but velocity was not strong enough to winnow the site of small debitage. Tests for the dipping of artefacts, effected usually through trampling in a soft substrate or through sediment scour at the upstream side of pieces (Behrensmeyer & Boaz, 1980: 87; Schick, 1986), were also negative: a majority of artefacts had a horizontal position and no clear preference was present in dips for the rest of the assemblage (Kuman, 1989: 165–167). A similar pattern was also present for the faunal specimens, 66% of which were in a horizontal position (Brink, 1987: 97).

The preservation and burial of the J1–Unit F occupations are thus ideal and the site is in a primary, if not also a near-pristine, context. This is no doubt due to the gentle and periodic sedimentation attributable to the springs and the lack of post-depositional

Artefact type	Ν	Total	Category	Percentage
Whole flakes <10 mm	97			
Chips <10 mm	565			
Whole flakes 10–20 mm	212			
Chips 10–20 mm	231			
1		1105	Flakes and chips <20 mm	67
Incomplete flakes >20 mm	123		1	
Split flakes >20 mm	12			
I I I I I I I I I I I I I I I I I I I		135	Incomplete flakes >20 mm	8
Complete flakes >20 mm			I III III III III III III III III III	
Irregular flakes	191			
Triangular flakes	12			
Triangular blades	50			
Flake-blades	76			
		329	Complete flakes >20 mm	20
Core trimming flakes	24			
Core rejuvenating flakes	3			
Chunks	28			
		55	"Waste"	3
Cores	10	00		5
Core fragments	3			
Core muginents	5	13	Cores and core fragments	1
Retouched flakes and blades		10	cores and core magnetics	-
Cutting tools	10			
Sidescrapers	2			
Burins	2			
Durino	2	14	Formal tools	1
Stone balls	2	11	i offici toolo	-
Hammerstones	1			
Tummer stones	1	3	Other	
		1654	Total	100
		1007	1000	100

Table 3. The Unit F artefact assemblage

disturbance in layers not affected by spring eye eruptions. Although this pattern is only established for the one sedimentary unit, it is likely that at least some of the other artefact assemblages were accumulated under similar conditions.

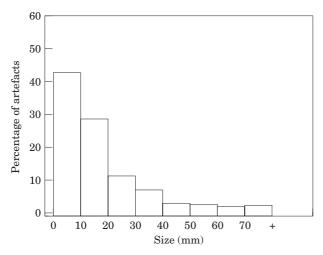


Figure 9. Size profile of the Unit F artefact assemblage (N=1563).

The uppermost MSA level, Unit E

The equivalent of Peat 3 is Unit E, which is the final MSA unit. The 116 artefacts in these levels are decayed but include three or four triangular flakes and 10 faceted striking platforms (Figure 7, Nos. 10–18). A date of $19,530 \pm 650$ years was obtained in 1954 with the early solid carbon technique, which is therefore only a minimum age. Following Unit E, there is a long hiatus in the cultural sequence represented in Unit D. The early part of the Later Stone Age (LSA) is absent and we do not know if the site was uninhabited or if there were poor depositional conditions or a later erosion of deposits. It is likely that the severe climatic conditions of the Last Glacial Maximum had a role to play in this hiatus.

The Later Stone Age levels

The first LSA level represented is the Lockshoek Industry in lower Unit B, a local variant of the Oakhurst Complex (or Smithfield A), which is dated between 8000 and 12,000 years elsewhere in the country (Wadley, 1993). Three ¹⁴C dates from Unit C, a paleosol at the base of lower Unit B, fit within this time span at 8790 ± 70 , $10,000 \pm 100$ and $11,700 \pm 110$

years (Kuman & Clarke, 1986), but dates for organic matter from such swampy deposits are often difficult due to contamination by successive generations of plants.

Conclusions

A long sequence of MSA occupation at the Florisbad springs is recorded in over 7 m of sands, silts and clays intercalated with four major horizons of organic sediments. The MSA sequence begins with early MSA assemblages broadly dated to $279,000 \pm 47,000$ years (Grun et al., 1996), which show some differences in raw materials with the overlying assemblages. These levels also appear to show less emphasis on prepared core technique, if the material excavated by Meiring (1956) is well provenanced and representative. The overlying assemblages are MSA but, with two exceptions, the samples are too small to characterize the industry. The first exception is from Unit M, dated to $157,000 \pm 32,000$ years (Grun *et al.*, 1996), which has a proportion of heavily retouched artefacts. The second exception is from Unit F, which has a large assemblage of expedient, lightly retouched MSA types and utilized flakes, dated to $121,000 \pm 6000$ years (Grun *et al.*, 1996). The expedient, special-purpose nature of these horizons could account for the low incidence of retouch and it would be premature to assume that more heavily retouched flakes are absent from this phase of the MSA. The sequence ends with a layer of decayed MSA artefacts which are beyond the range of ¹⁴C dating. From the small samples of artefacts in all but two of the units, it is not yet possible to describe any particular cultural sequence for the site. However, the provenanced material does document a generalized form of MSA with formal tools of medium size. No very small-sized tools are present, as are documented, for example, at cave sites such as Rose Cottage Cave or in Howieson's Poort assemblages (Volman, 1984; Wadley & Harper, 1989). Several very large points and blades retrieved in past decades are not provenanced and have not yet been duplicated in excavated samples.

Florisbad owes its long depositional sequence to spring activity which incorporated and reworked much aeolian sediment mobilized during dry phases. The springs supported vegetation which, over time, trapped aeolian sediments and incorporated them in the springs' sediment load. Overall, the sediments indicate a low-energy subaqueous environment similar to lakes, ponds or backwater sites. Even the coarsest sands in the sequence have preserved a series of primary context MSA horizons in Unit F, representing multiple shortterm occupations on the shore of a lake which focused on the hunting and butchery of medium-sized bovids and possibly the scavenging of hippo carcasses (Kuman & Clarke, 1986; Brink, 1987; Henderson, 1996). Burial of these occupations was periodic and gentle enough to preserve even the most delicate chipping debris.

Clearly, there were fluctuations in the level of spring discharge over time. Variations within sedimentary units reflect both the intensity of the spring discharge and the extent of the flooded area, corresponding to different microenvironments over time. Pools would have existed when the springs were very active, while swamps and bogs would have encroached during drier phases, creating at times the peaty palaeosol horizons. The new dates for Florisbad (Grun *et al.*, 1996) now provide a chronological framework for these climatic shifts and a better appreciation of the antiquity of the associated hominid cranium, as well as the first good placement of the MSA artefact sequence in time.

Acknowledgements

We thank the National Museum (Bloemfontein) for financing the Florisbad excavation and research. Study of the sediments was supported by a Senate Research Committee grant from the University of the Witwatersrand to R.J.C. and was performed in the Geomorphologic Laboratory of the Department of Geology, University of California, Berkeley, and at the Laboratory of Geomorphology at the University of Haifa. SEM work was conducted at the Geological Survey of Israel in Jersusalem. Shannon Raugust and Lea Wittenberg assisted with the sedimentological analysis. Tina Coombes drew Figures 4-7; Wendy Voorvelt and Alan Marshall also assisted with some of the drawings. The Boise Fund of the University of Oxford, the L.S.B. Leakey Foundation and the University of Pennsylvania provided field grants to K. K. in 1981–1982. We thank Dr Gail Ashley, Dr Andre Keyser and the anonymous reviewers for their comments on various drafts of this work and James Brink and Zoe Henderson for helpful discussions.

References

- Behrensmeyer, A. K. & Dechant Boaz, D. E. (1980). The recent bones of Amboseli National Park, Kenya, in relation to East African paleoecology. In (A. K. Behrensmeyer & A. P. Hill, Eds) *Fossils in the Making: Vertebrate Taphonomy and Paleoecology*. Chicago: University of Chicago Press, pp. 72–92.
- Binford, L. R. (1978). Nunamiut Ethnoarchaeology. New York: Academic Press.
- Brain, C. K. (1976). Some principles in the interpretation of bone accumulations associated with man. In (G. Ll. Isaac & E. R. McCown, Eds) *Human Origins, Louis Leakey and the East African Evidence.* California: W. A. Benjamin, pp. 96–116.
- Brink, J. (1987). The archaeozoology of Florisbad, Orange Free State. Memoirs van die Nasionale Museum, Bloemfontein, No. 24.
- Brink, J. S., Henderson, Z. L. & Rossouw, L. (1996). Guide to the Florisbad Quaternary Site. National Museum, Bloemfontein.
- Broom, R. (1913). Man contemporaenous with extinct animals in South Africa. *Annals of the South African Museum* XII, 13–16.
- Bull, P. A. & Goldberg, P. (1985). Scanning electron microscope analysis of sediments from Tabun cave, Mount Carmel, Israel. *Journal of Archaeological Science* 12, 177–185.

1424 K. Kuman et al.

- Butzer, K. W. (1984a). Archaeology and Quaternary environment in the interior of southern Africa. In (R. G. Klein, Ed.) Southern African Prehistory and Paleoenvironments. Rotterdam and Boston: A. A. Balkema, pp. 1–64.
- Butzer, K. W. (1984b). Late Quaternary environments in South Africa. In (J. C. Vogel, Ed.) *Late Cainozoic Palaeoclimates of the Southern Hemisphere*. Rotterdam and Boston: A. A. Balkema, pp. 235–264.
- Butzer, K. W. (1988). Sedimentological interpretation of the Florisbad spring deposits, South Africa. *Palaeoecology of Africa and the Surrounding Islands* 19, 181–189.
- Clarke, R. J. (1985). A new reconstruction of the Florisbad cranium with notes on the site. In (E. Delson, Ed.) Ancestors: The Hard Evidence. New York: Alan R. Liss, pp. 301–305.
- Cooke, H. B. S. (1963). Pleistocene mammal faunas of Africa, with particular reference to southern Africa. In (F. C. Howell, & F. Bourliere, Eds) *African Ecology and Human Evolution*. Chicago: Aldine, pp. 65–116.
- Cooke, H. B. S. (1967). The Pleistocene sequence in South Africa and problems of correlation. In (W. W. Bishop & J. D. Clark, Eds) *Background to Evolution in Africa*. Chicago: University of Chicago Press, pp. 175–184.
- Dreyer, T. F. (1935). A human skull from Florisbad, Orange Free State, with a note on the endocranial cast, by C. U. Ariens Kappers. *Proceedings of the Academy of Science of Amsterdam* **38**, 119–128.
- Dreyer, T. F. (1938). The archaeology of the Florisbad deposits. Argeologiese Navorsing van die Nasionale Museum, Bloemfontein 1, 65–77.
- Dreyer, T. F. & Lyle, A. (1931). New Fossil Mammals and Man from South Africa. Bloemfontein: Nasionale Pers.
- El-Ella, R. A. & Coleman, J. M. (1985). Discrimination between depositional environments using grain-size analysis. *Sedimentol*ogy **32**, 743–748.
- Ewer, R. F. (1957). The fossil pigs of Florisbad. *Researches of the National Museum, Bloemfontein* 1, 239–257.
- Ewer, R. F. (1962). A note on some South African fossil otters. *Researches of the National Museum, Bloemfontein* 1, 275–279.
- Folk, R. L. (1966). A review of grain-size parameters. *Sedimentology* 6, 73–93.
- Friedman, G. M. (1961). Distinction between dune, beach, and river sands from their textural characteristics. *Journal of Sedimentary Petrology* **31**, 514–529.
- Friedman, G. M. & Sanders, J. E. (1978). Principles of Sedimentology. New York: John Wiley & Sons.
- Frison, G. (1979). Observations on the use of stone tools: dulling of working edges of some chipped stone tools in bison butchering. In (B. Hayden, Ed.) *Lithic Use-Wear Analysis*. New York: Academic Press, pp. 259–268.
- Goodwin, A. J. H. & van Riet Lowe, C. (1929). The Stone Age cultures of South Africa. Annals of the South African Museum 27, 1–289.
- Grobler, N. J. & Loock, J. C. (1988a). Morphological development of the Florisbad deposit. *Palaeoecology of Africa and the Surrounding Islands* 19, 163–168.
- Grobler, N. J. & Loock, J. C. (1988b). The Florisbad mineral spring: its characteristics and genesis. Navorsinge van die Nasionale Museum, Bloemfontein 5, 473–485.
- Grun, R., Brink, J. S., Spooner, N. A., Taylor, L., Stringer, C. B., Franciscus, R. G. & Murray, A. S. (1996). Direct dating of Florisbad hominid. *Nature* 382, 500–501.
- Henderson, Z. (1995). Florisbad, South Africa: over 120,000 years of human activity. Nyame Akuma 44, 53–56.
- Henderson, Z. (1996). Interesting hippopotamus finds at Florisbad. *Culna* (Magazine of the National Museum, Bloemfontein). 50, 29–30.
- Hendey, Q. B. (1974*a*). The Late Cenozoic Carnivora of the South-Western Cape Province. *Annals of the South African Museum* **63**, 1–369.
- Hendey, Q. B. (1974b). Faunal dating of the Late Cenozoic of southern Africa, with special reference to the Carnivora. *Quater*nary Research 4, 149–161.

- Hoffman, A. C. (1953). The fossil alcelaphines of South Africa genera Pelorocera, Lunatoceras and Alcelaphus. Researches of the National Museum, Bloemfontein 1, 41–56.
- Hoffman, A. C. (1955). Important contributions of the Orange Free State to our knowledge of primitive man. *South African Journal of Science* 51, 163–168.
- Hooijer, D. A. (1958). Pleistocene remains of *Hippopotamus* from the Orange Free State. *Researches of the National Museum*, *Bloemfontein* 1, 259–266.
- Isaac, G. Ll. (1967). Towards the interpretation of occupation debris: some experiments and observations. *Kroeber Anthropologi*cal Society Papers V, 31–57.
- Jones, B., Renaut, R. W. & Rosen, M. R. (1997). Biogenicity of silica preparation around geysers and hot-spring vents, North Island, New Zeland. *Journal of Sedimentary Research* 67, 88–104.
- Joubert, A. (1990). Die Swaternere fontein-en verwante lakustriene afsettings by Florisbad, Oranje-Vrystaat. M.Sc. Thesis, University of the Orange Free State, Bloemfontein.
- Joubert, A. & Visser, J. N. J. (1991). Approximate age of the thermal spring and lacustrine deposits at Florisbad, Orange Free State. *Navorsinge van die Nasionale Museum, Bloemfontein* 7, 97–111.
- Keeley, L. H. (1980). Experimental Determination of Stone Tool Uses. Chicago: University of Chicago Press.
- Klein, R. G. (1984). The large mammals of southern Africa: late Pliocene to Recent. In (R. G. Klein, Ed.) *Southern African Prehistory and Paleoenvironments*. Rotterdam and Boston: A. A. Balkema, pp. 107–146.
- Krings, M., Stone, A., Schmitz, R. W., Krainitzki, H., Stoneking, M. & Paabo, S. (1997). Neandertal DNA sequences and the origin of modern humans. *Cell* **90**, 19–30.
- Krinsley, D. H. & Doornkamp, J. C. (1973). Atlas of Quartz Sand Surface Textures. Cambridge: Cambridge University Press.
- Kuman, K. (1989). Florisbad and =/Gi: the contribution of openair sites to study of the Middle Stone Age in Southern Africa.
 Ph.D. Thesis, University of Pennsylvania. Ann Arbor, Michigan: University Microfilms.
- Kuman, K. & Clarke, R. J. (1986). Florisbad—new investigations at a Middle Stone Age hominid site in South Africa. *Geoarchaeology* 1, 103–125.
- Lambiase, J. J. (1980). Hydraulic control of grain-size distribution. Sedimentology 27, 433–446.
- Lawrence, R. A. (1979). Experimental evidence for the significance of attributes used in edge-damage analysis. In (B. Hayden, Ed.) *Lithic Use-Wear Analysis*. New York: Academic Press, pp. 113– 121.
- Le Ribault, L. (1975). L'exoscopie, methode et applications. *Notes et Memoirs* **12**, Paris: Compagnie Francaise des Petroles.
- Loock, J. C. & Grobler, N. J. (1988). The regional geology of Florisbad. Navorsinge van die Nasionale Museum, Bloemfontein 5, 489–497.
- Meiring, A. J. D. (1956). The Macrolithic Culture of Florisbad. Researches of the National Museum, Bloemfontein 1, 205–237.
- Odell, G. H. (1981). The mechanics of use-breakage of stone tools: some testable hypotheses. *Journal of Field Archaeology* 8, 197–209.
- Pedley, H. M. (1990). Classification and environmental models of cool freshwater tufa. *Sedimentary Geology* 68, 143–154.
- Rightmire, G. P. (1978). Florisbad and human population succession in southern Africa. *American Journal of Physical Anthropology* 48, 475–486.
- Rindl, M. M. (1915). The mineral spring on the farm Rietfontein, District Brandfort, O.F.S. South African Journal of Science 12, 579–588.
- Rubidge, B. S. & Brink, J. S. (1985). Preliminary survey of the extent and nature of the Pleistocene sedimentary deposits at Florisbad, South Africa. *Navorsinge van die Nasionale Museum, Bloemfontein* 5, 69–76.
- Sampson, C. G. (1972). The Stone Age Industries of the Orange River Scheme and South Africa. Bloemfontein: National Museum Memoir, No. 6.
- Sampson, C. G. (1974). The Stone Age Archaeology of Southern Africa. New York: Academic Press.

The Florisbad Middle Stone Age Site 1425

- Schick, K. D. (1986). Stone Age Sites in the Making. Oxford: Cambridge Monographs in African Archaeology, B.A.R. International Series 319.
- Schwartz, J. H. & Tattersall, I. (1996). Significance of some previously unrecognized apomorphies in the nasal region of *Homo* neanderthalensis. Proceedings of the National Academy of Science, U.S.A. 93, 10852–10854.
- Scott, L. & Brink, J. S. (1992). Quaternary palaeoenvironments of pans in central south Africa: palynological and palaeontological evidence. SA Geograaf 19, 22–34.
- Tankard, E. J. (1974). Surface textures of detrital grains: an application of electron microscopy to archaeology. *Archaeological Society of South Africa* 2, 46–54.
- Tringham, R., Cooper, G., Odell, G., Voytek, B. & Whitman, A. (1974). Experimentation in the formation of edge damage: a new approach to lithic analysis. *Journal of Field Archaeology* 1, 171– 196.
- Van Zinderen Bakker, E. M. (1988). Palynological studies of the Florisbad deposits (South Africa): a preliminary note. *Palaeoecol*ogy of Africa and the Surrounding Islands 19, 161–162.
- Van Zinderen Bakker, E. M. (1989). Middle Stone Age palaeoenvironments at Florisbad (South Africa). *Palaeoecology of Africa and* the Surrounding Islands 20, 133–154.
- Van Zinderen Bakker, E. M. (1995). Archaeology and palynology. South African Archaeological Bulletin 50, 98–105.

- Visher, G. S. (1969). Grain size distribution and depositional processes. *Journal of Sedimentary Petrology* **34**, 1074–1106.
- Visser, K. N. J. & Joubert, A. (1991). Cyclicity in the Late Pleistocene to Holocene spring and lacustrine deposits at Florisbad, Orange Free State. South African Journal of Geology 94, 123– 131.
- Volman, T. P. (1981). The Middle Stone Age in the Southern Cape. Ph.D. Thesis, University of Chicago. Ann Arbor, Michigan: University Microfilms.
- Volman, T. P. (1984). Early prehistory of southern Africa. In (R. G. Klein, Ed.) Southern African Prehistory and Paleoenvironments. Boston and Rotterdam: A. A. Balkema, pp. 169–220.
- Wadley, L. (1993). The Pleistocene Later Stone Age south of the Limpopo River. Journal of World Prehistory 7, 243–296.
- Wadley, L. & Harper, P. (1989). Rose Cottage Cave revisited: Malan's Middle Stone Age collection. South African Archaeological Bulletin 44, 23–32.
- Wells, L. H. (1962). Pleistocene faunas and the distribution of mammals in southern Africa. *Annals of the Cape Provincial Museum* 2, 37–40.
- Wells, L. H. (1967). Antelopes in the Pleistocene of southern Africa. In (J. D. Clark & W. W. Bishop, Eds) *Background to Evolution in Africa*. Chicago: University of Chicago Press, pp. 99–107.
- Yellen, J. E. (1977). Archaeological Approaches to the Present. New York: Academic Press.